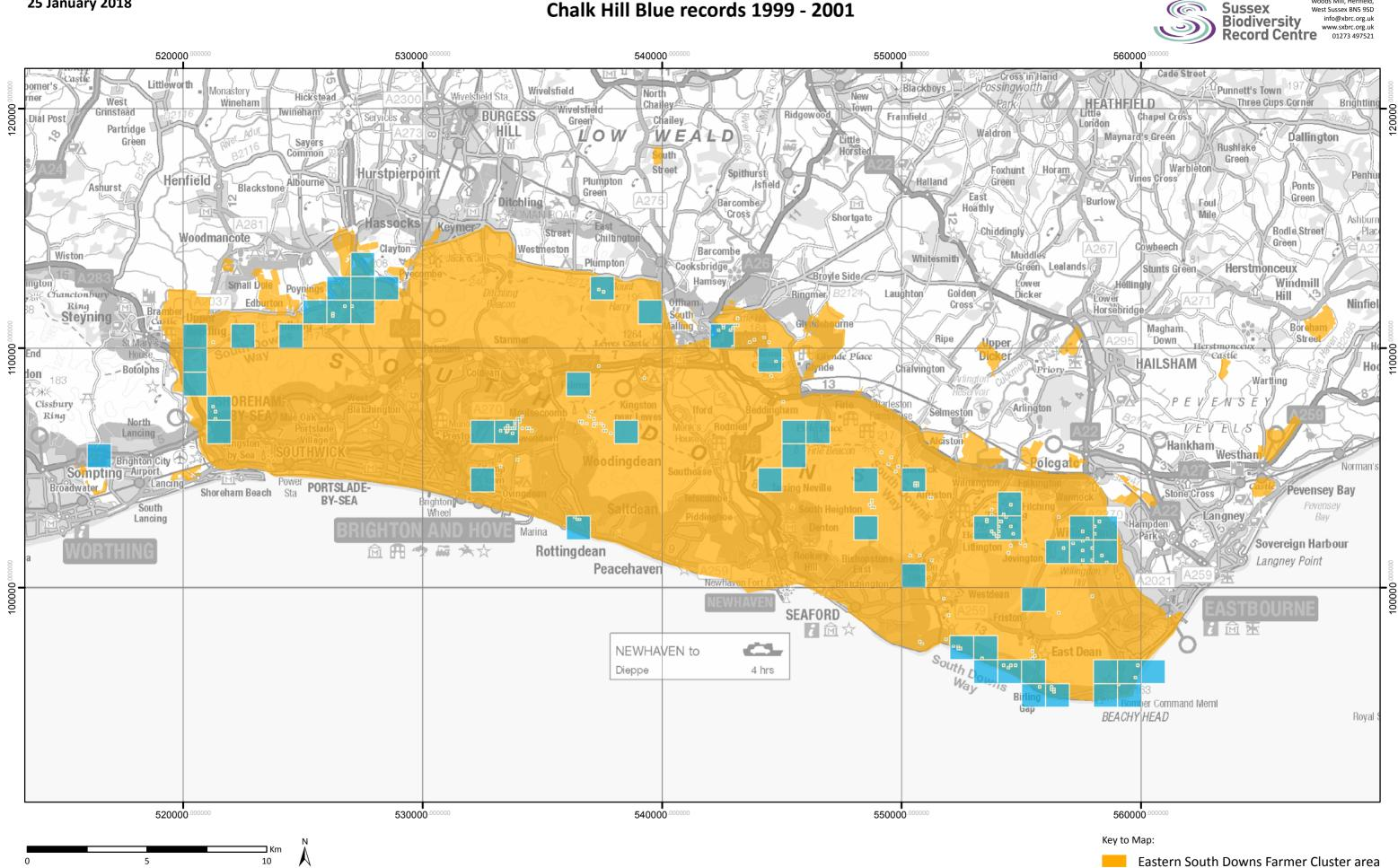
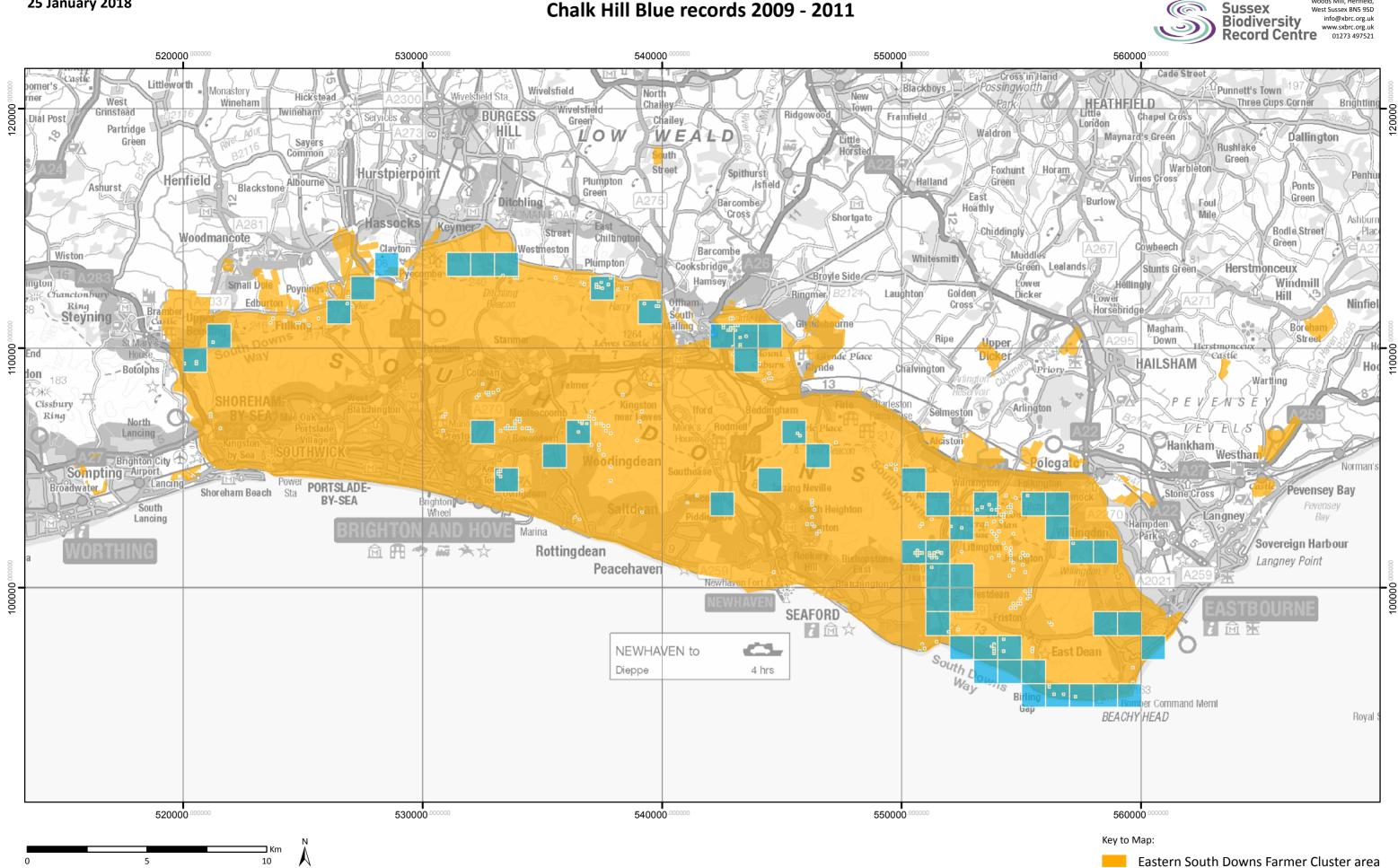
### Chalk Hill Blue records 1999 - 2001



This map contains Ordnance Survey Open Data © Crown copyright and database rights 2018 Ordnance Species Record

Species data is provided to SxBRC by a range of individual recorders, recording groups, private, public and charitable sector organisations. Data remains the property of the

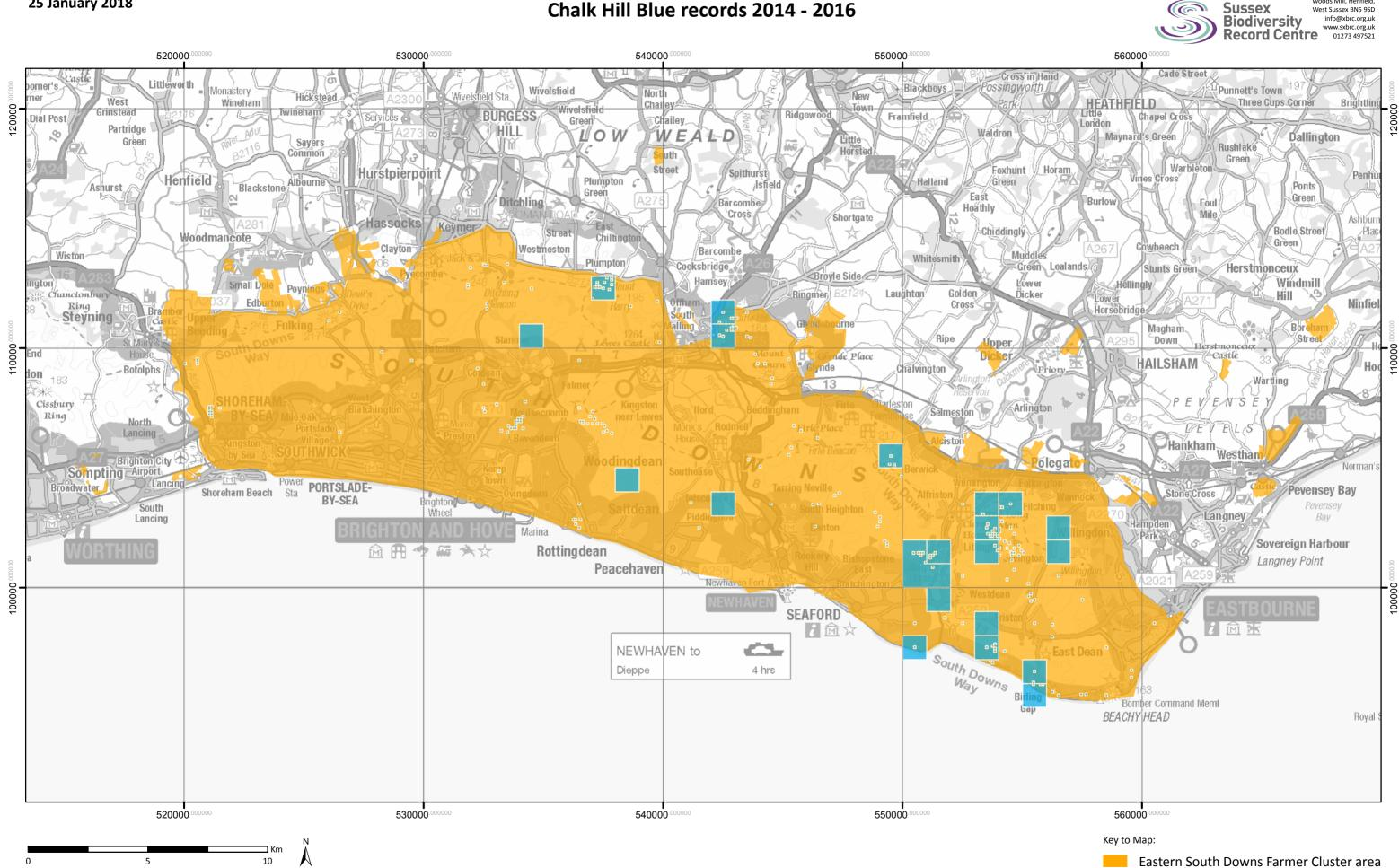
### Chalk Hill Blue records 2009 - 2011



This map contains Ordnance Survey Open Data © Crown copyright and database rights 2018 Ordnance Species Record

Species data is provided to SxBRC by a range of individual recorders, recording groups, private, public and charitable sector organisations. Data remains the property of the

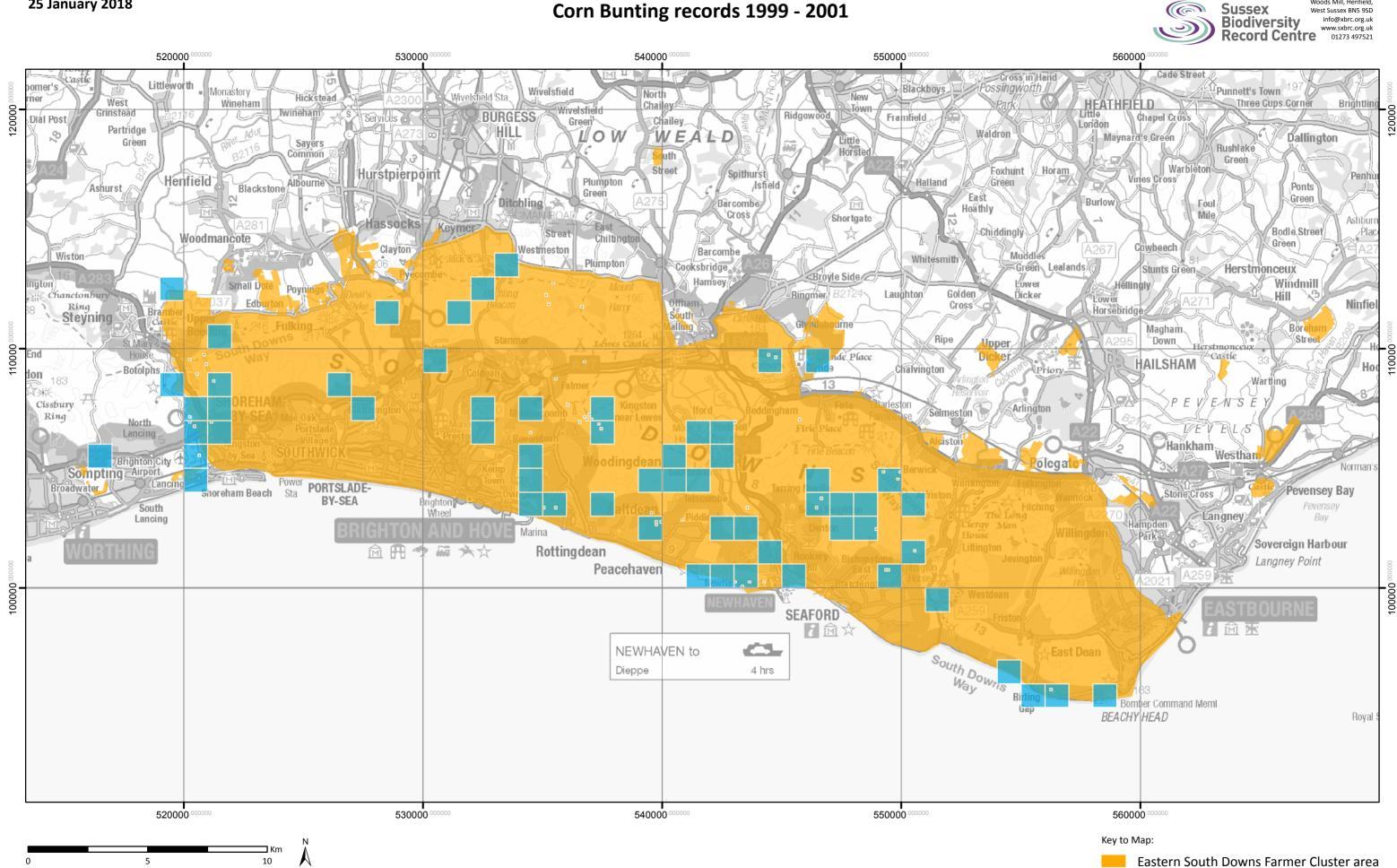
### Chalk Hill Blue records 2014 - 2016



This map contains Ordnance Survey Open Data © Crown copyright and database rights 2018 Ordnance Species Record

Species data is provided to SxBRC by a range of individual recorders, recording groups, private, public and charitable sector organisations. Data remains the property of the

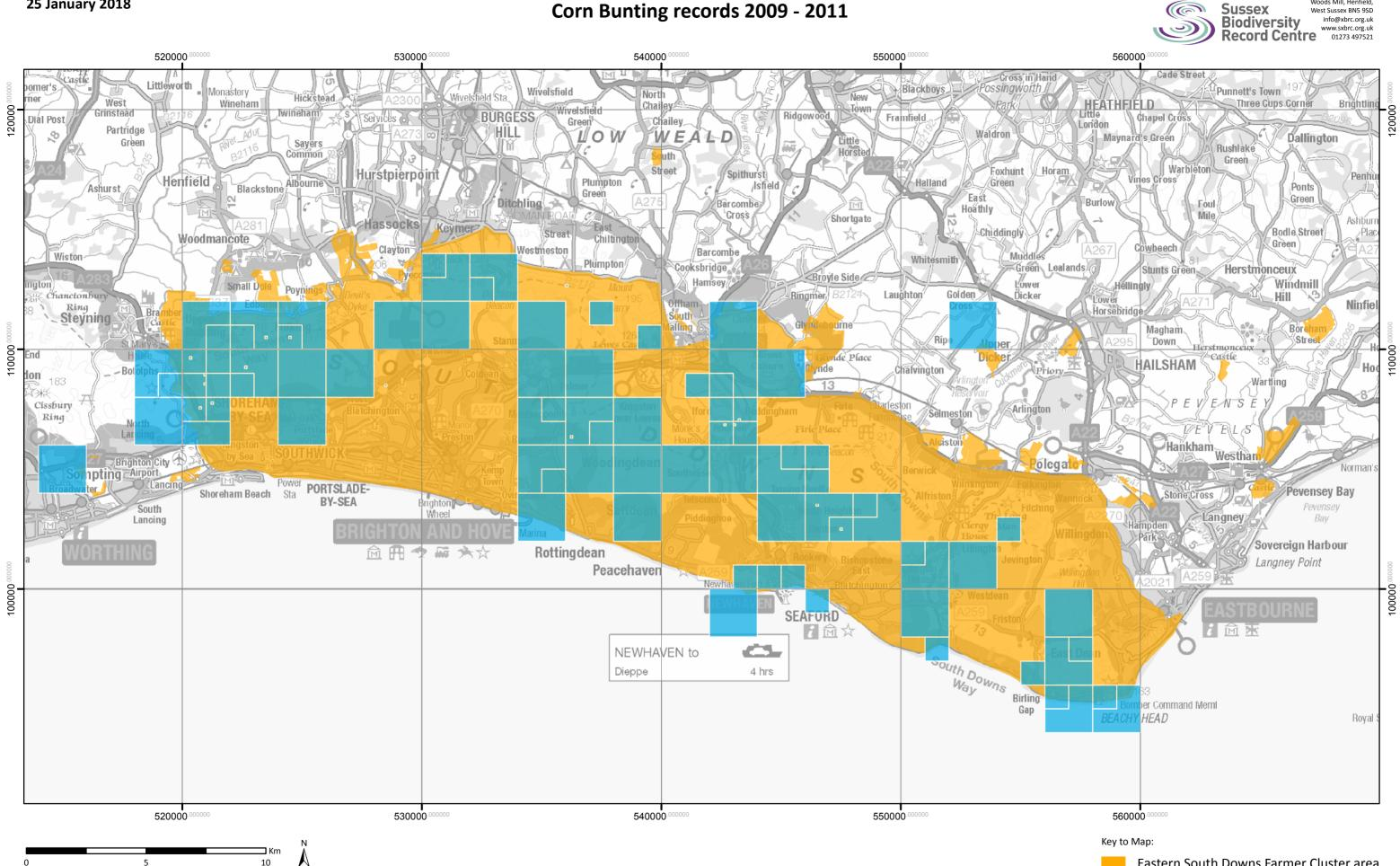
# Corn Bunting records 1999 - 2001



This map contains Ordnance Survey Open Data © Crown copyright and database rights 2018 Ordnance Species Record

Species data is provided to SxBRC by a range of individual recorders, recording groups, private, public and charitable sector organisations. Data remains the property of the

# Corn Bunting records 2009 - 2011



This map contains Ordnance Survey Open Data © Crown copyright and database rights 2018 Ordnance

5

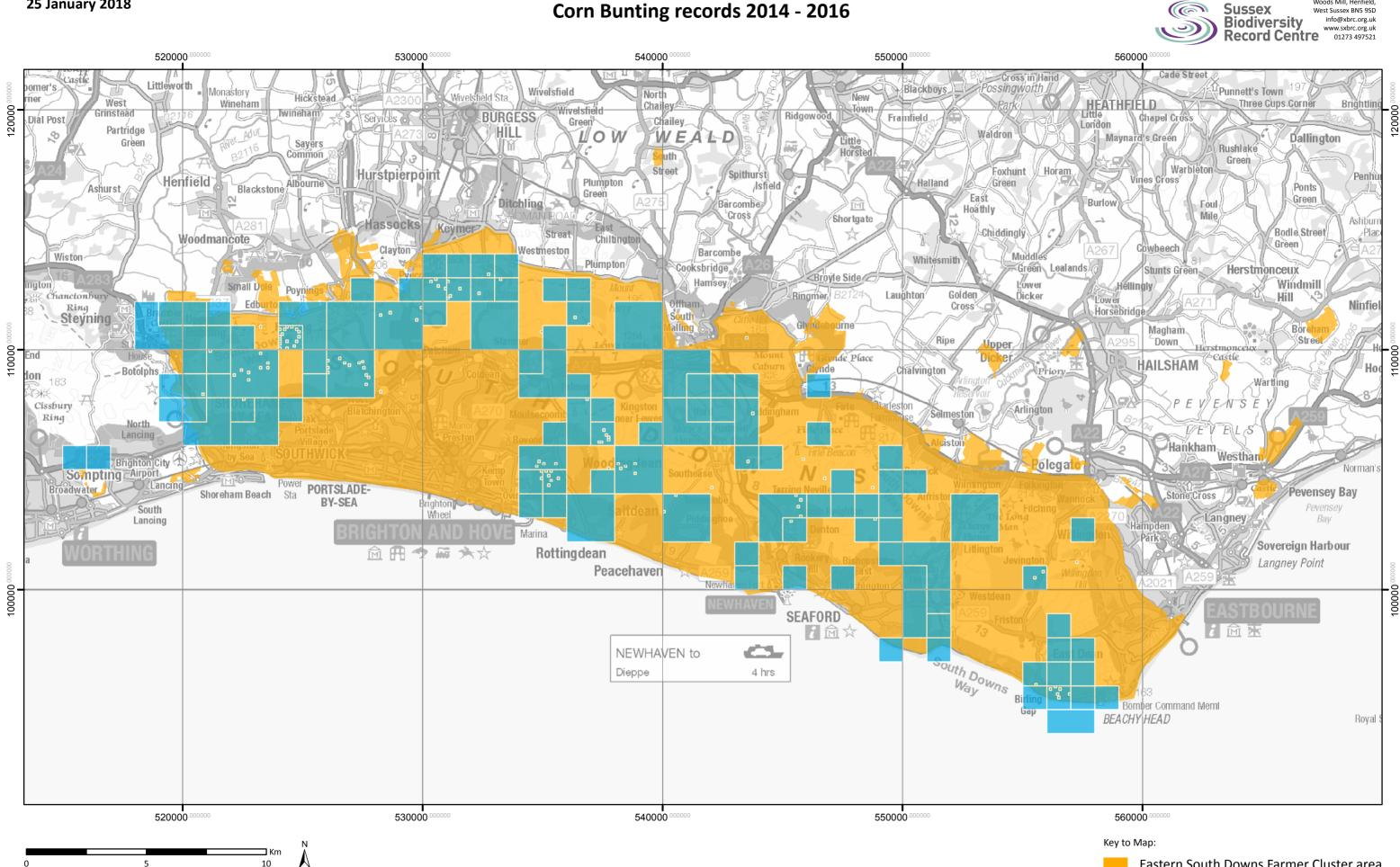
10

Eastern South Downs Farmer Cluster area Species Record

Woods Mill, Henfield,

West Sussex BN5 9SD

# Corn Bunting records 2014 - 2016



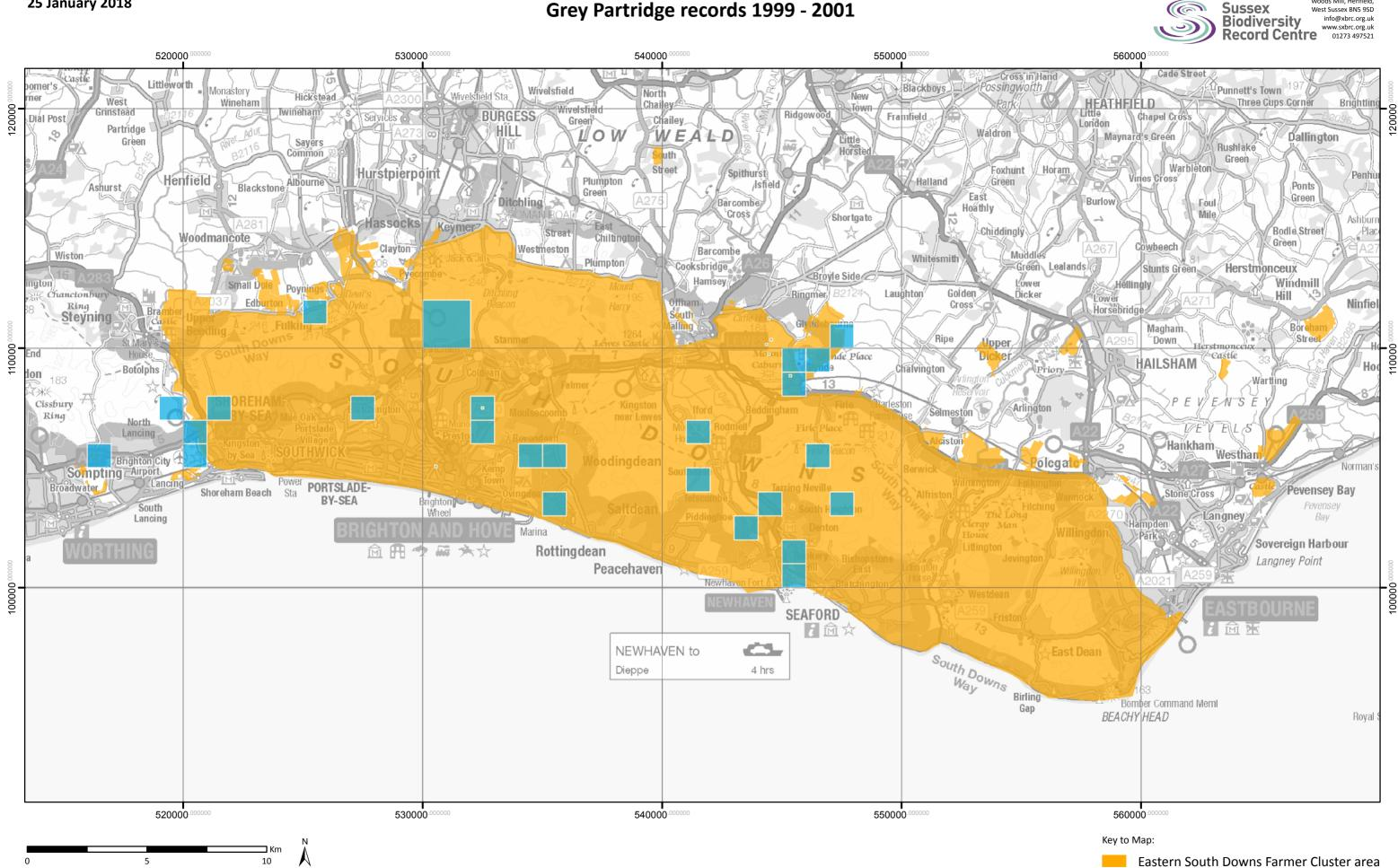
5

10

Eastern South Downs Farmer Cluster area Species Record

Woods Mill, Henfield,

# Grey Partridge records 1999 - 2001



Species Record

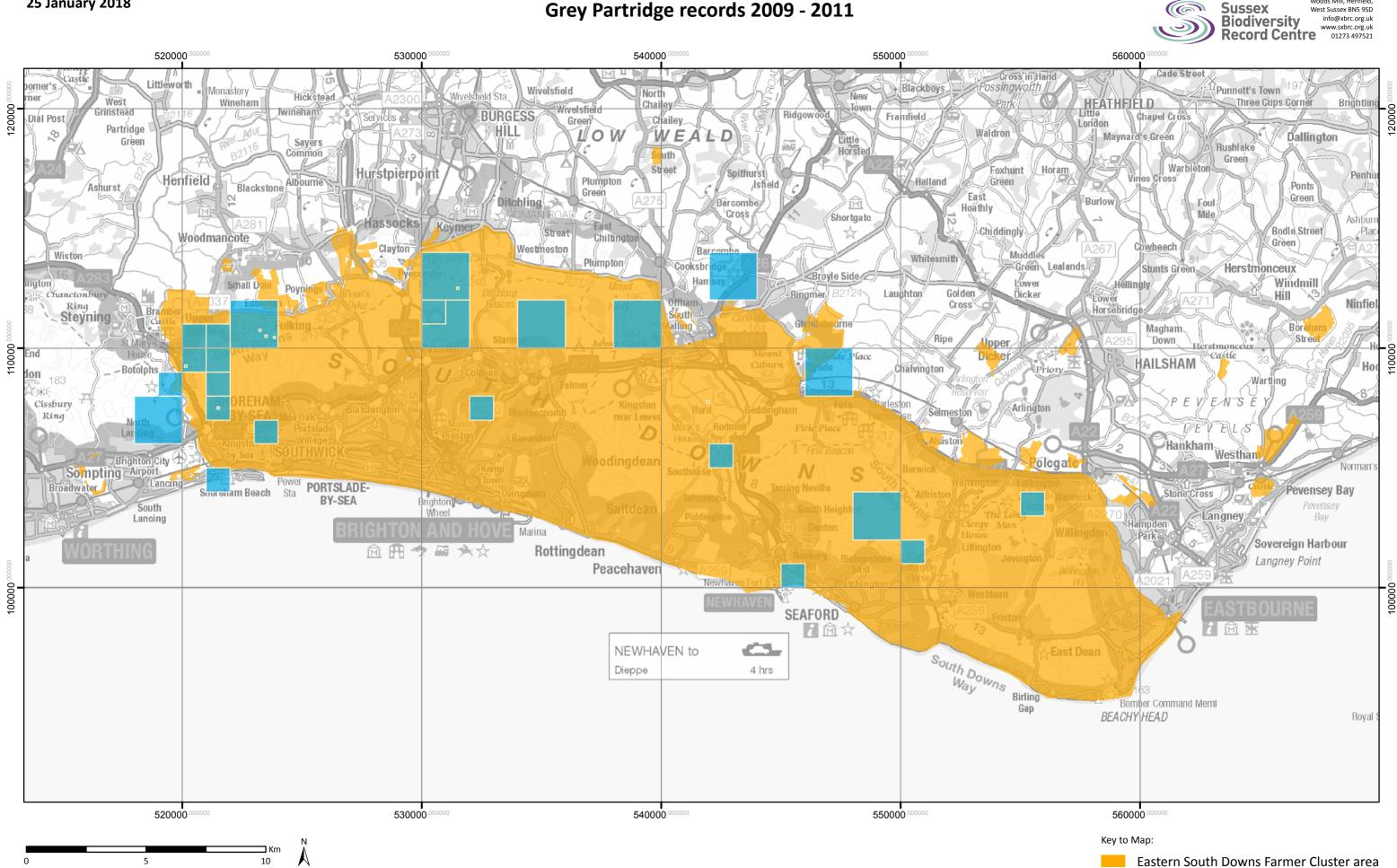
Species data is provided to SxBRC by a range of individual recorders, recording groups, private, public and charitable sector organisations. Data remains the property of the

Woods Mill, Henfield,

West Sussex BN5 9SD

 $\bigcirc$ 

# Grey Partridge records 2009 - 2011



This map contains Ordnance Survey Open Data © Crown copyright and database rights 2018 Ordnance Species Record

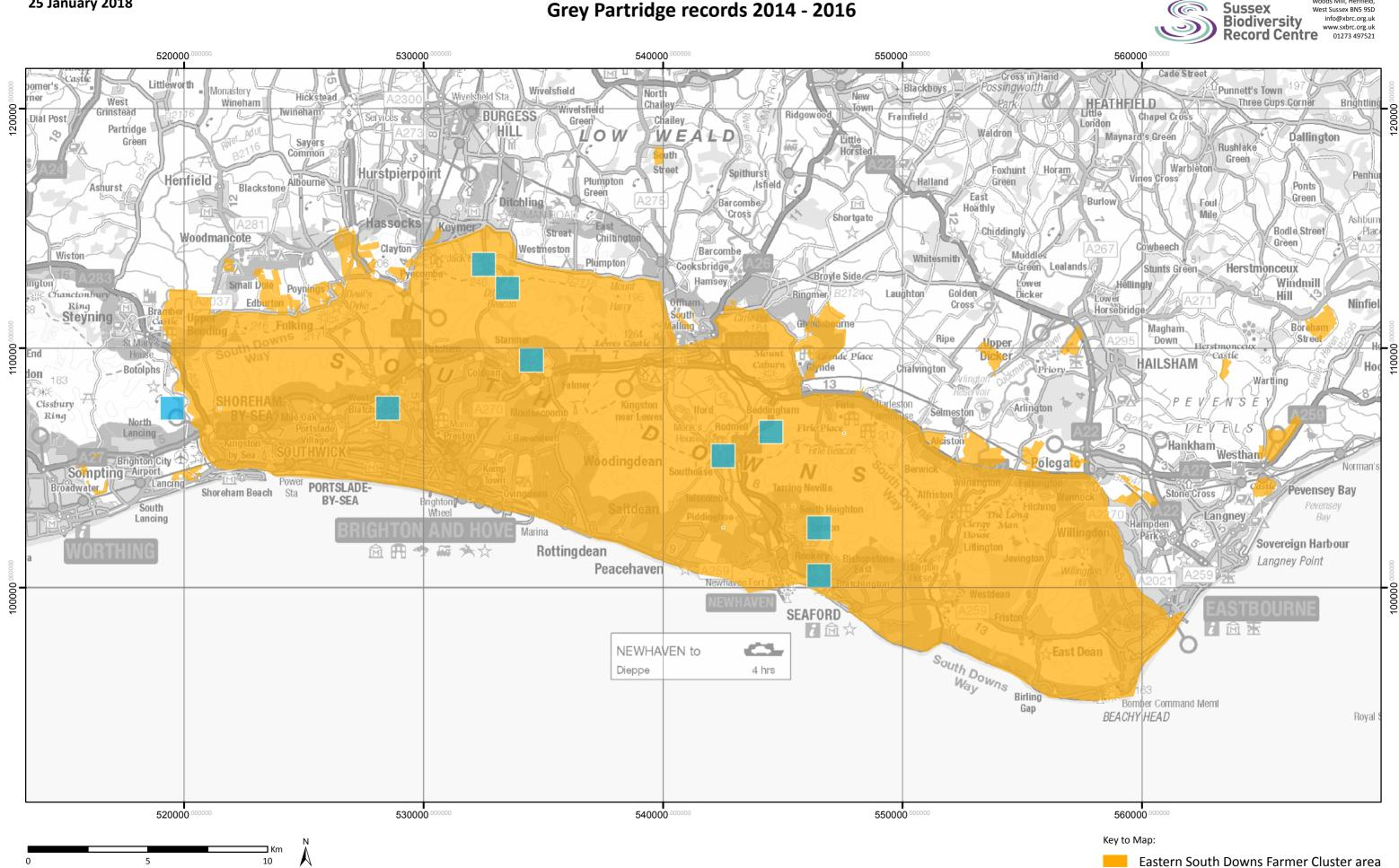
Species data is provided to SxBRC by a range of individual recorders, recording groups, private, public and charitable sector organisations. Data remains the property of the

Woods Mill, Henfield,

West Sussex BN5 9SD

 $\bigcirc$ 

# Grey Partridge records 2014 - 2016



This map contains Ordnance Survey Open Data © Crown copyright and database rights 2018 Ordnance Species Record

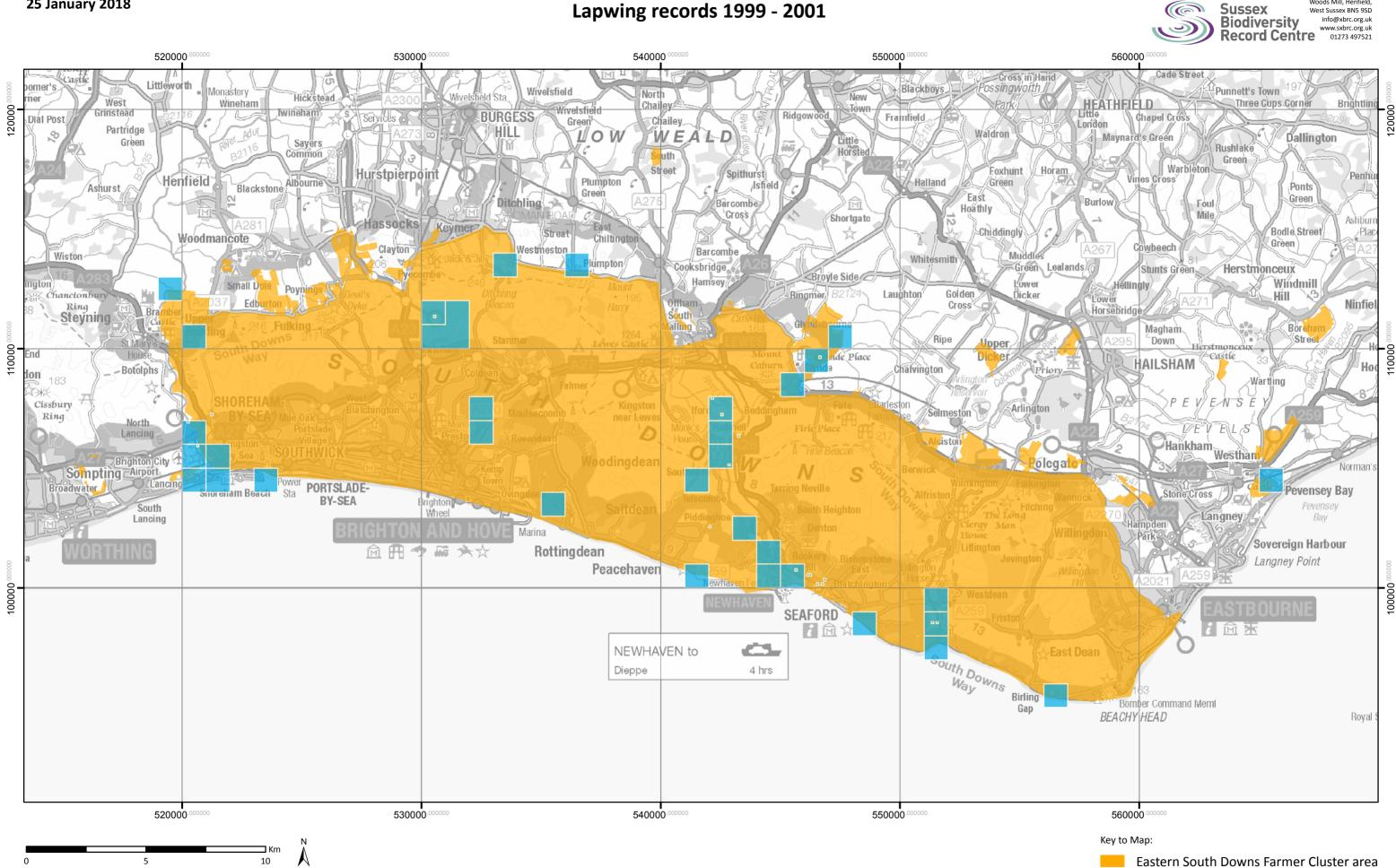
Species data is provided to SxBRC by a range of individual recorders, recording groups, private, public and charitable sector organisations. Data remains the property of the

Woods Mill, Henfield,

West Sussex BN5 9SD

 $\bigcirc$ 

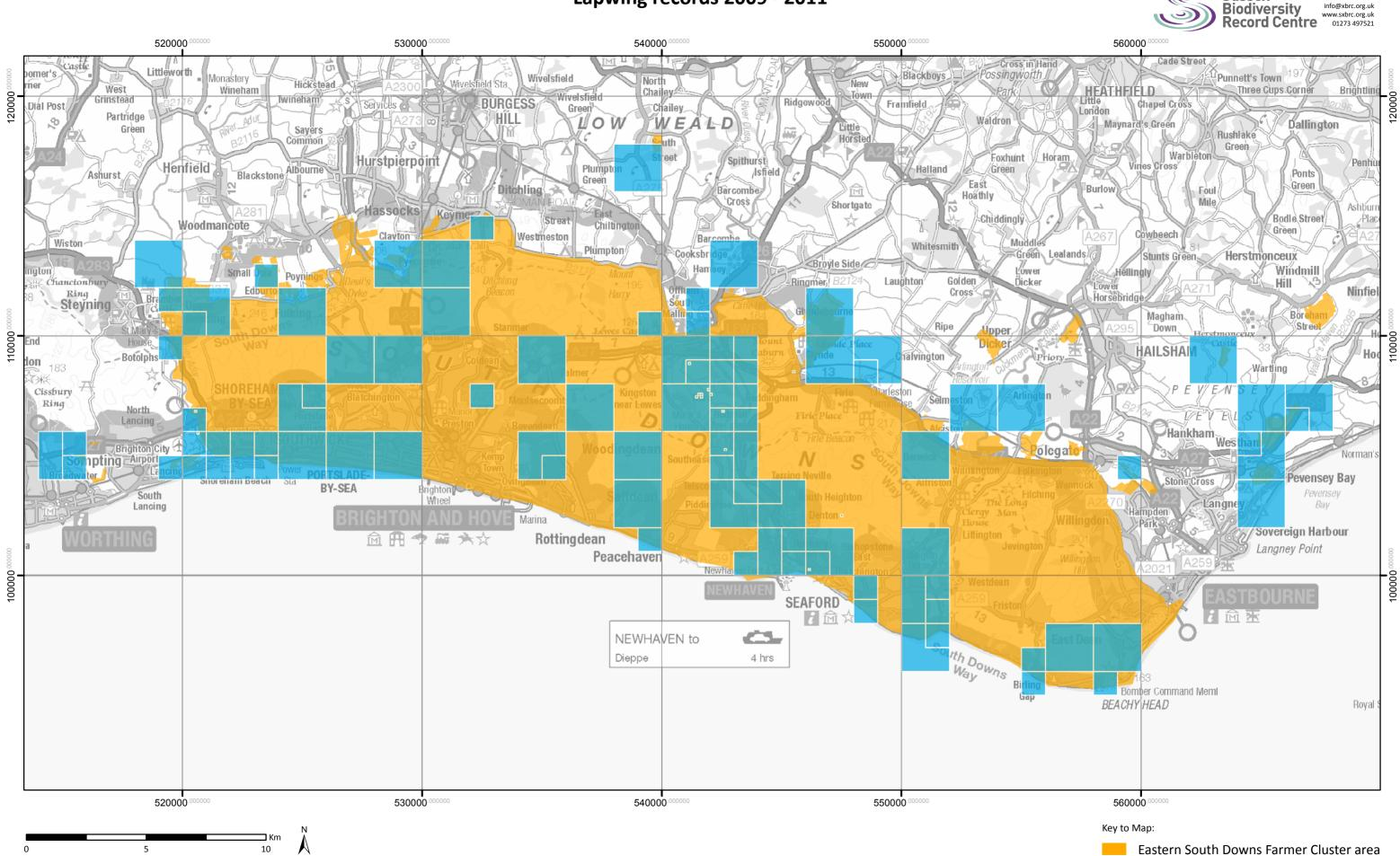
# Lapwing records 1999 - 2001



This map contains Ordnance Survey Open Data © Crown copyright and database rights 2018 Ordnance Species Record

Species data is provided to SxBRC by a range of individual recorders, recording groups, private, public and charitable sector organisations. Data remains the property of the

# Lapwing records 2009 - 2011



#### Species Record

Species data is provided to SxBRC by a range of individual recorders, recording groups, private, public and charitable sector organisations. Data remains the property of the

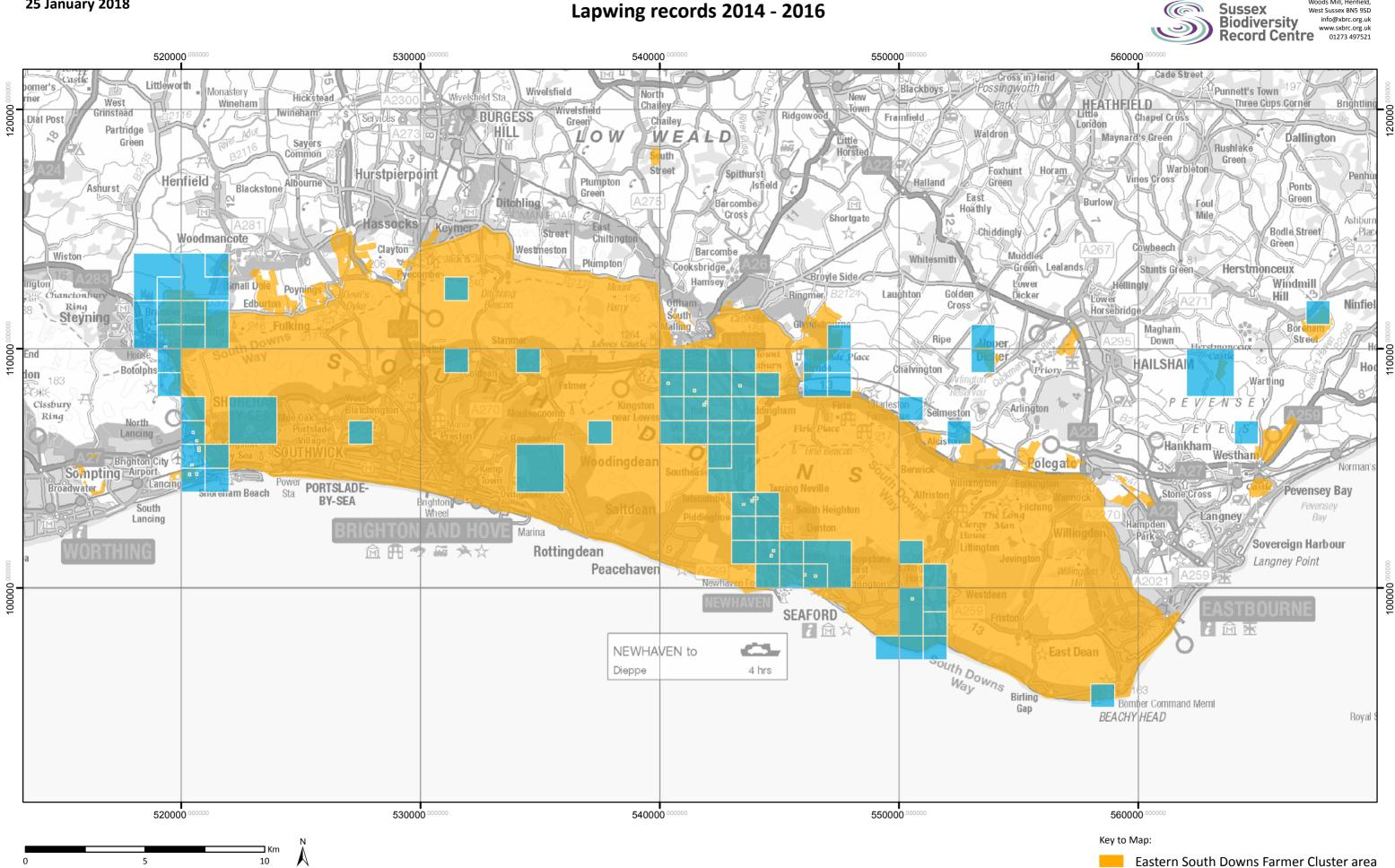
Woods Mill, Henfield,

West Sussex BN5 9SD

 $(\bigcirc$ 

Sussex

# Lapwing records 2014 - 2016



This map contains Ordnance Survey Open Data © Crown copyright and database rights 2018 Ordnance

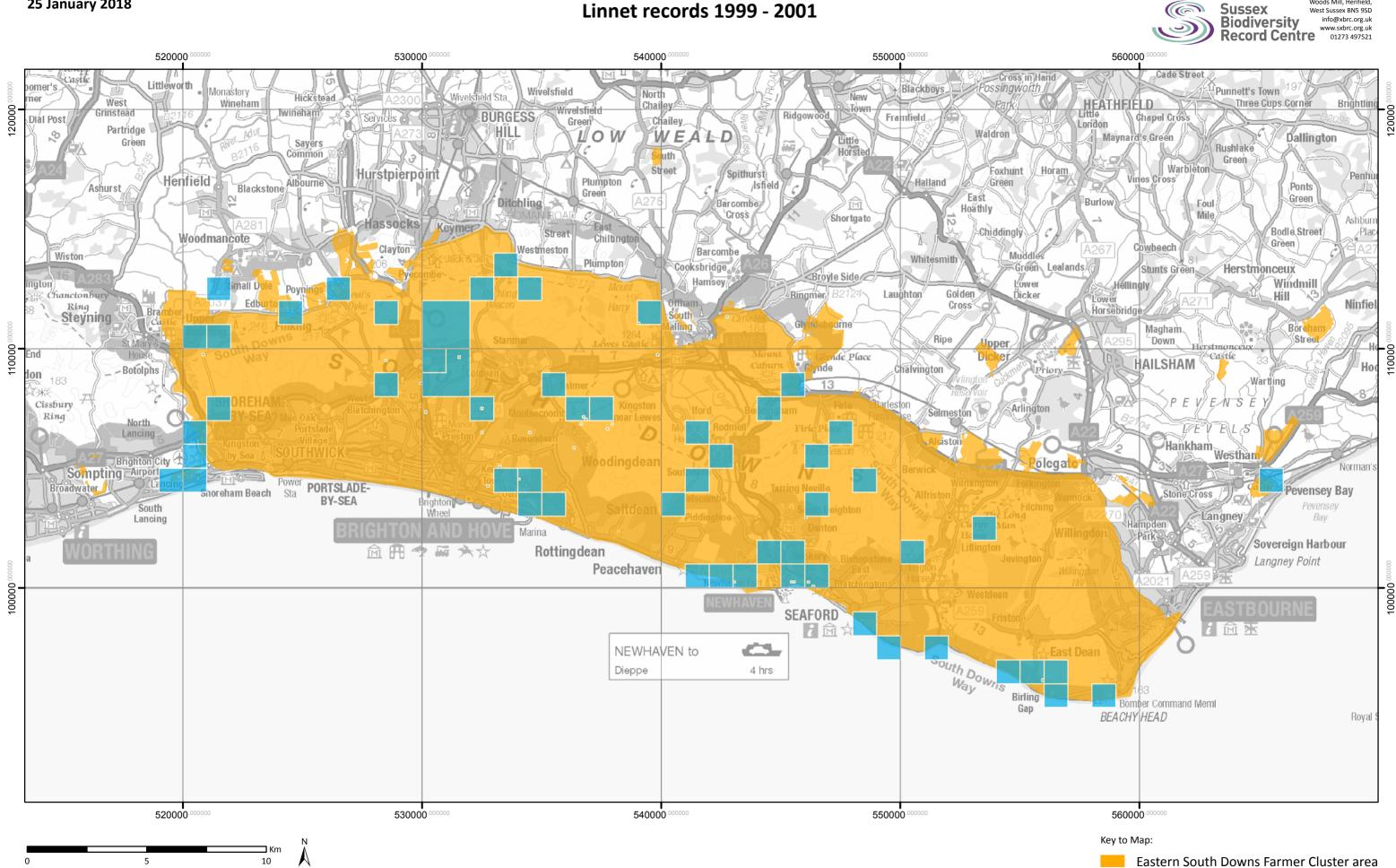


Species data is provided to SxBRC by a range of individual recorders, recording groups, private, public and charitable sector organisations. Data remains the property of the

Woods Mill, Henfield,

West Sussex BN5 9SD

#### Linnet records 1999 - 2001

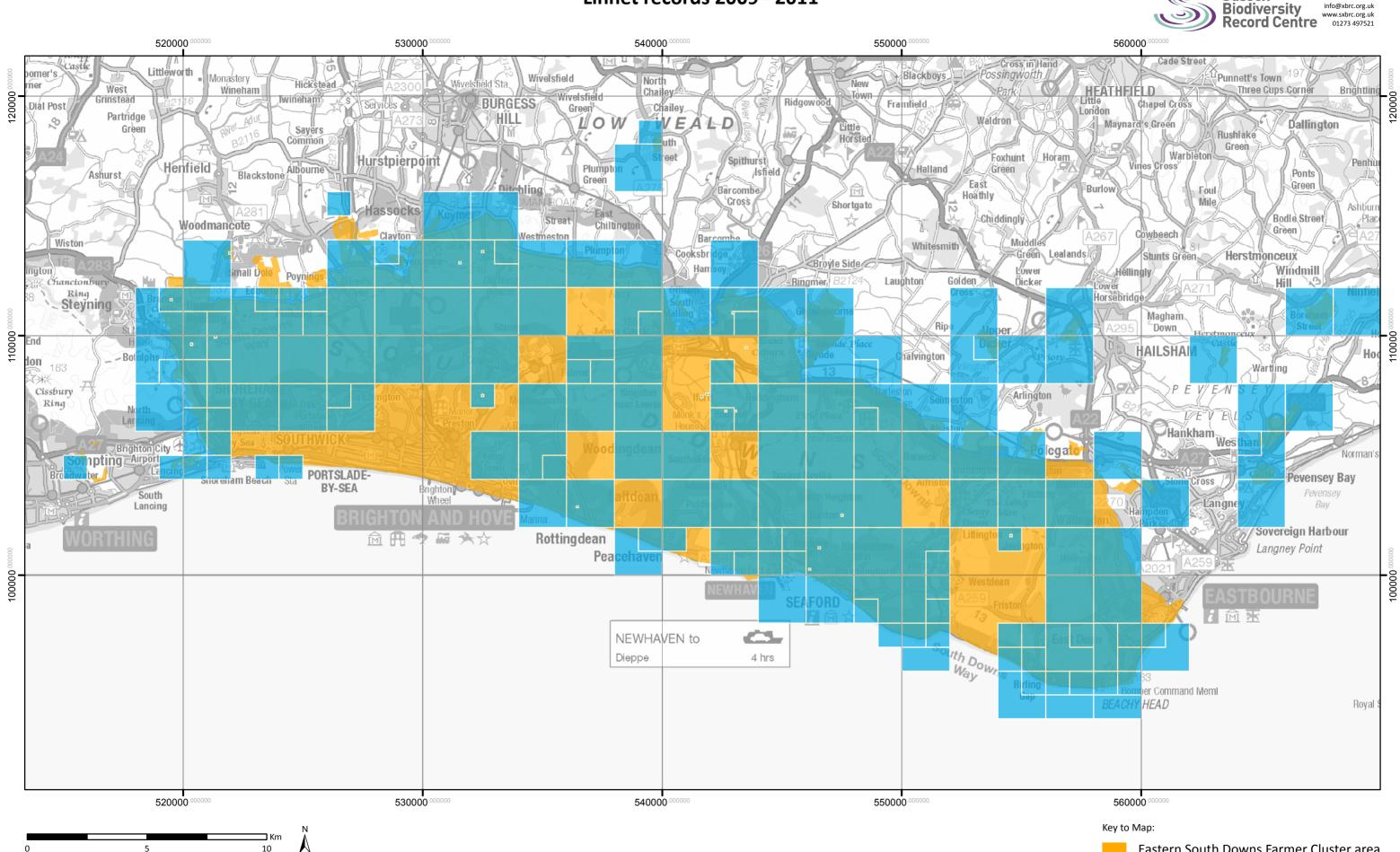


This map contains Ordnance Survey Open Data © Crown copyright and database rights 2018 Ordnance



Species data is provided to SxBRC by a range of individual recorders, recording groups, private, public and charitable sector organisations. Data remains the property of the

#### Linnet records 2009 - 2011



5

10

# Eastern South Downs Farmer Cluster area Species Record

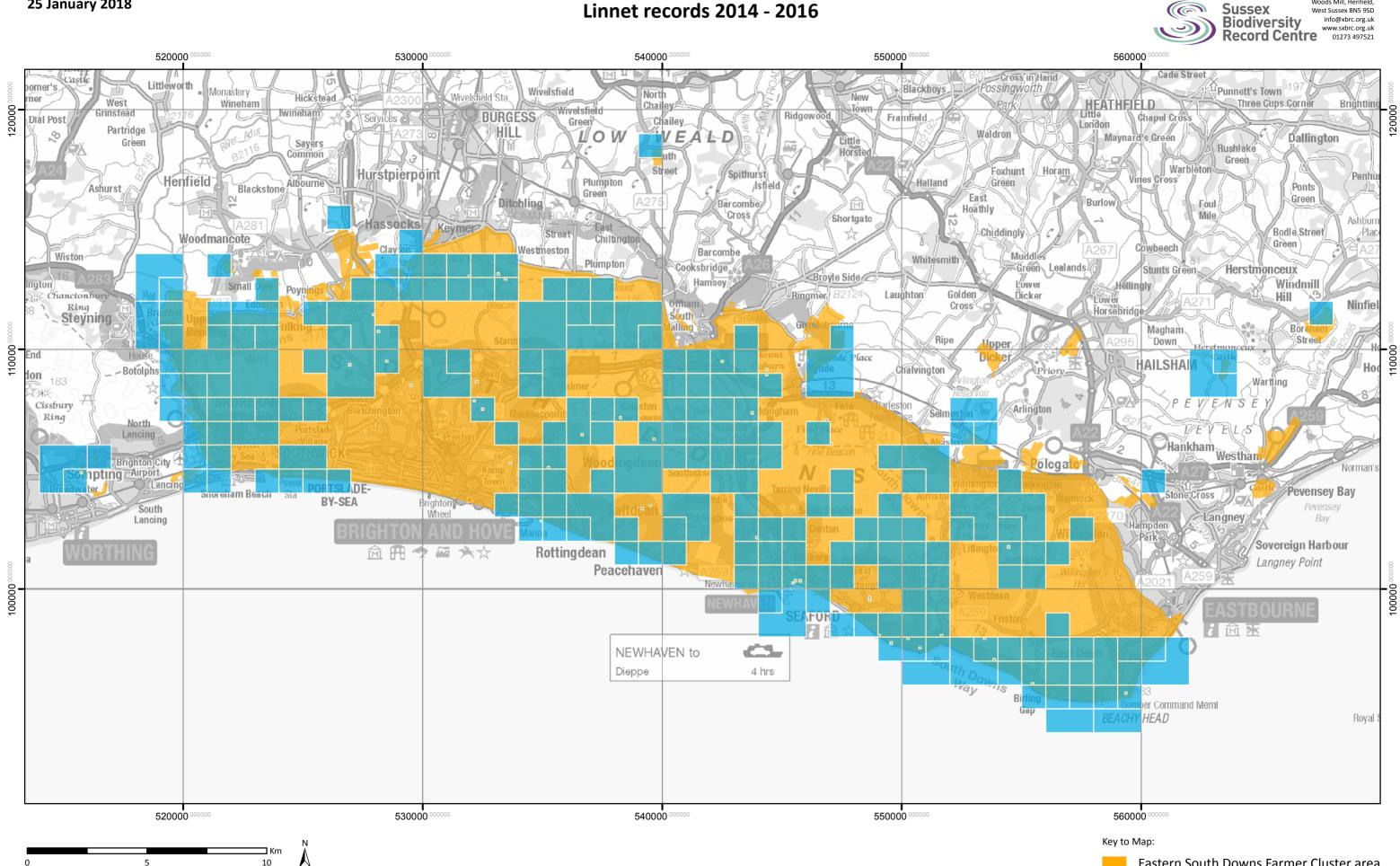
Woods Mill, Henfield,

West Sussex BN5 9SD

 $(\bigcirc$ 

Sussex

### Linnet records 2014 - 2016



This map contains Ordnance Survey Open Data © Crown copyright and database rights 2018 Ordnance

5

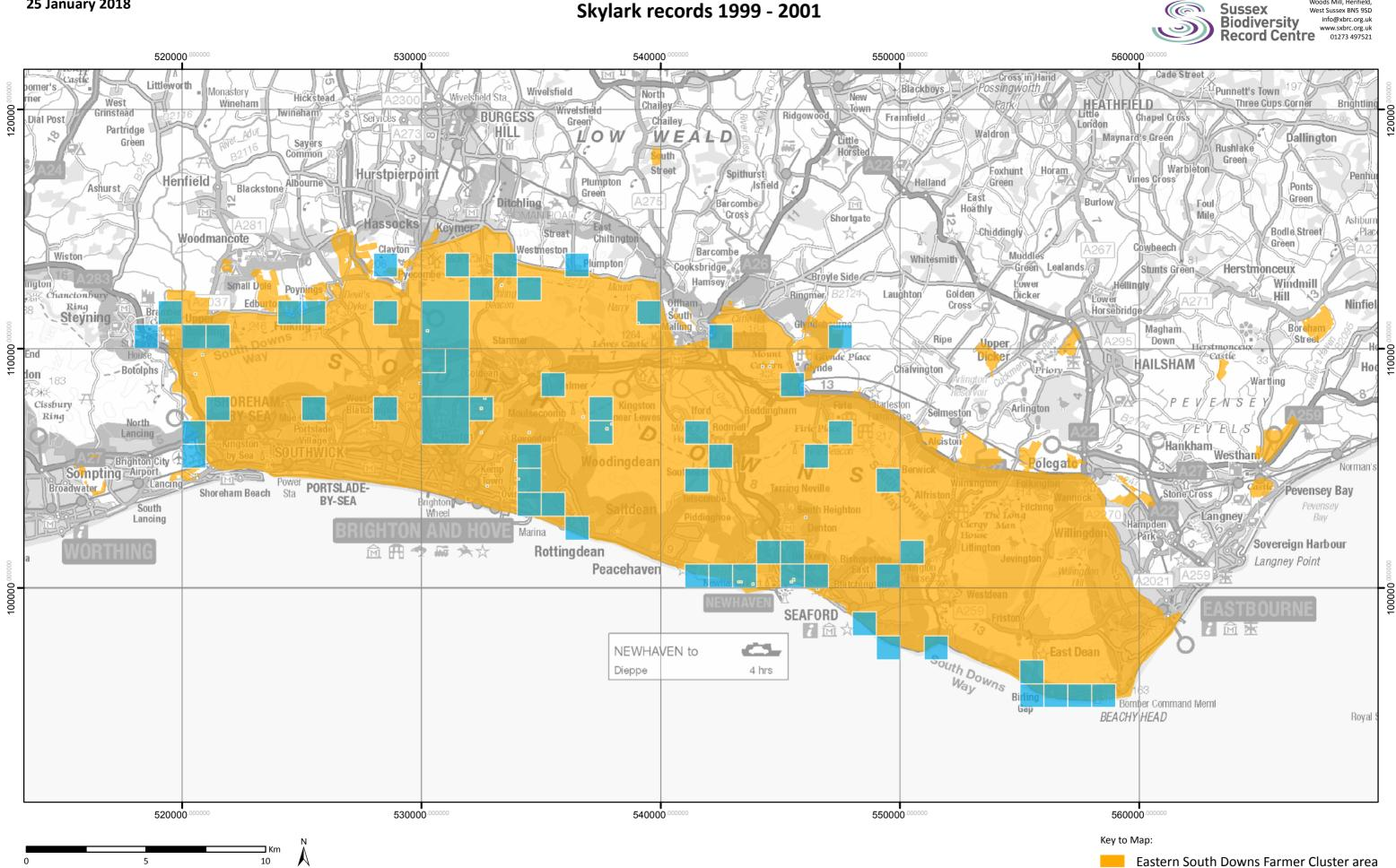
10

# Eastern South Downs Farmer Cluster area Species Record

Woods Mill, Henfield,

West Sussex BN5 9SD

# Skylark records 1999 - 2001



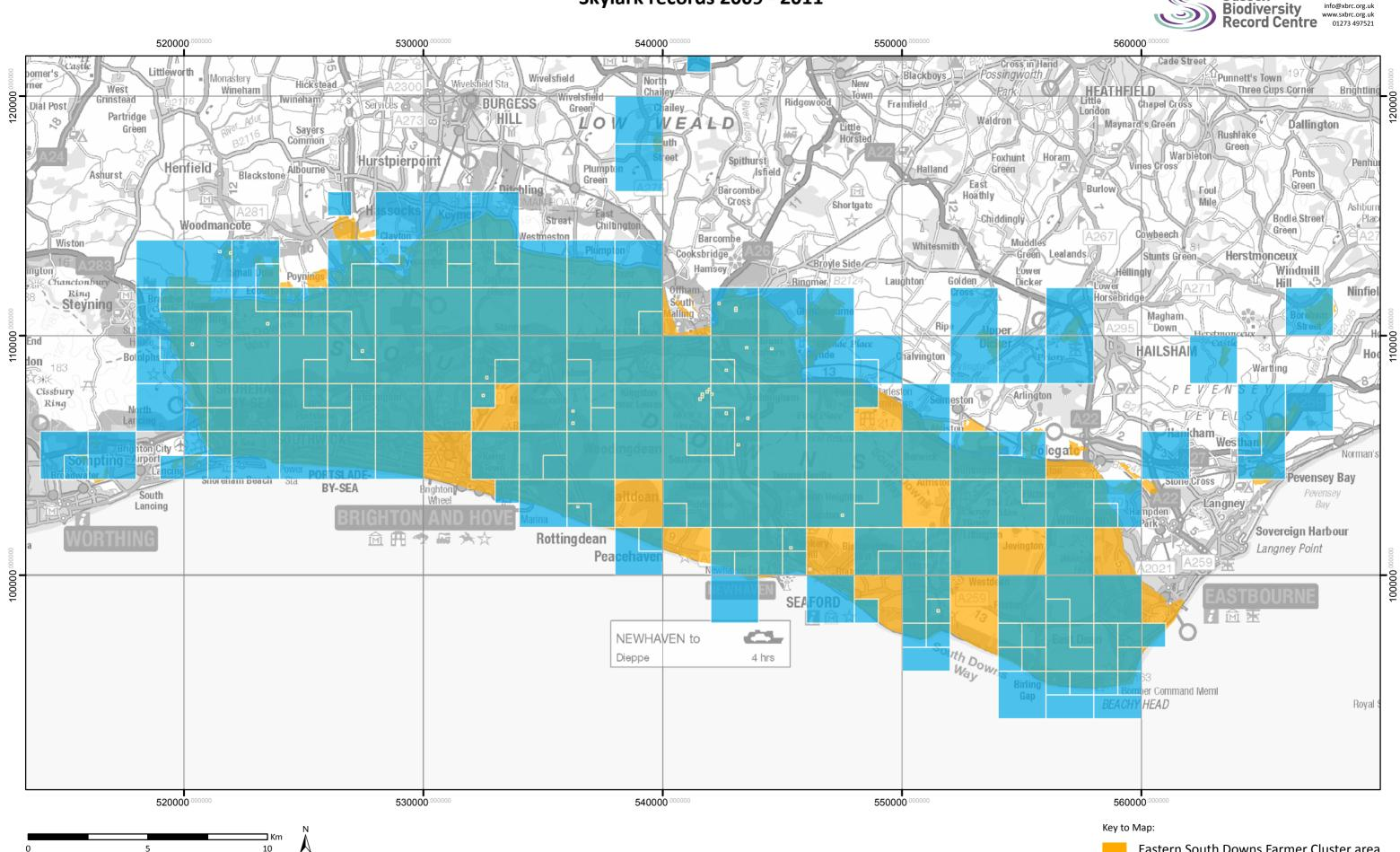
This map contains Ordnance Survey Open Data © Crown copyright and database rights 2018 Ordnance Species Record

Species data is provided to SxBRC by a range of individual recorders, recording groups, private, public and charitable sector organisations. Data remains the property of the

Woods Mill, Henfield,

West Sussex BN5 9SD

# Skylark records 2009 - 2011



This map contains Ordnance Survey Open Data © Crown copyright and database rights 2018 Ordnance

5

10

# Eastern South Downs Farmer Cluster area Species Record

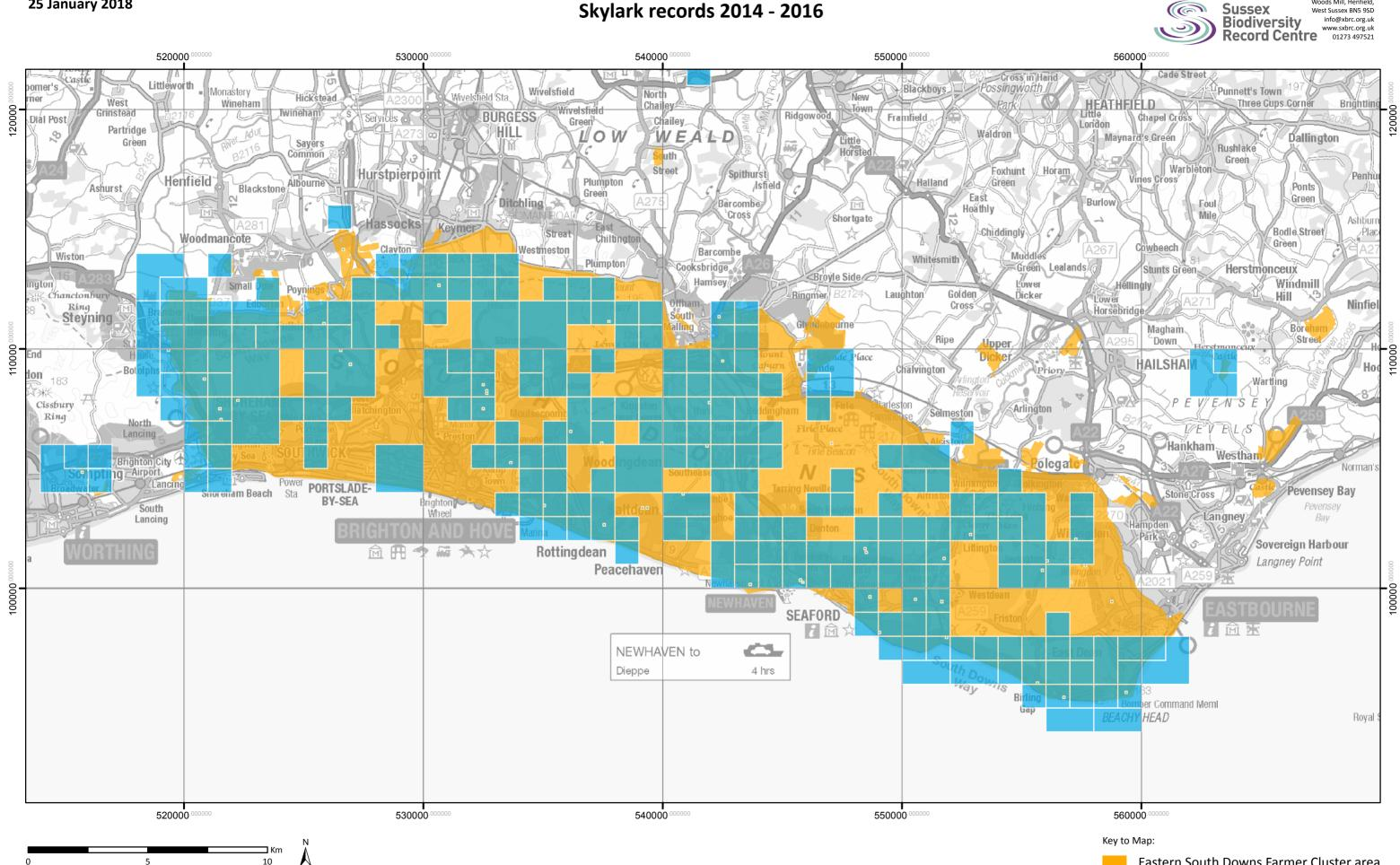
Woods Mill, Henfield,

West Sussex BN5 9SD

 $\square$ 

Sussex

# Skylark records 2014 - 2016



This map contains Ordnance Survey Open Data © Crown copyright and database rights 2018 Ordnance

5

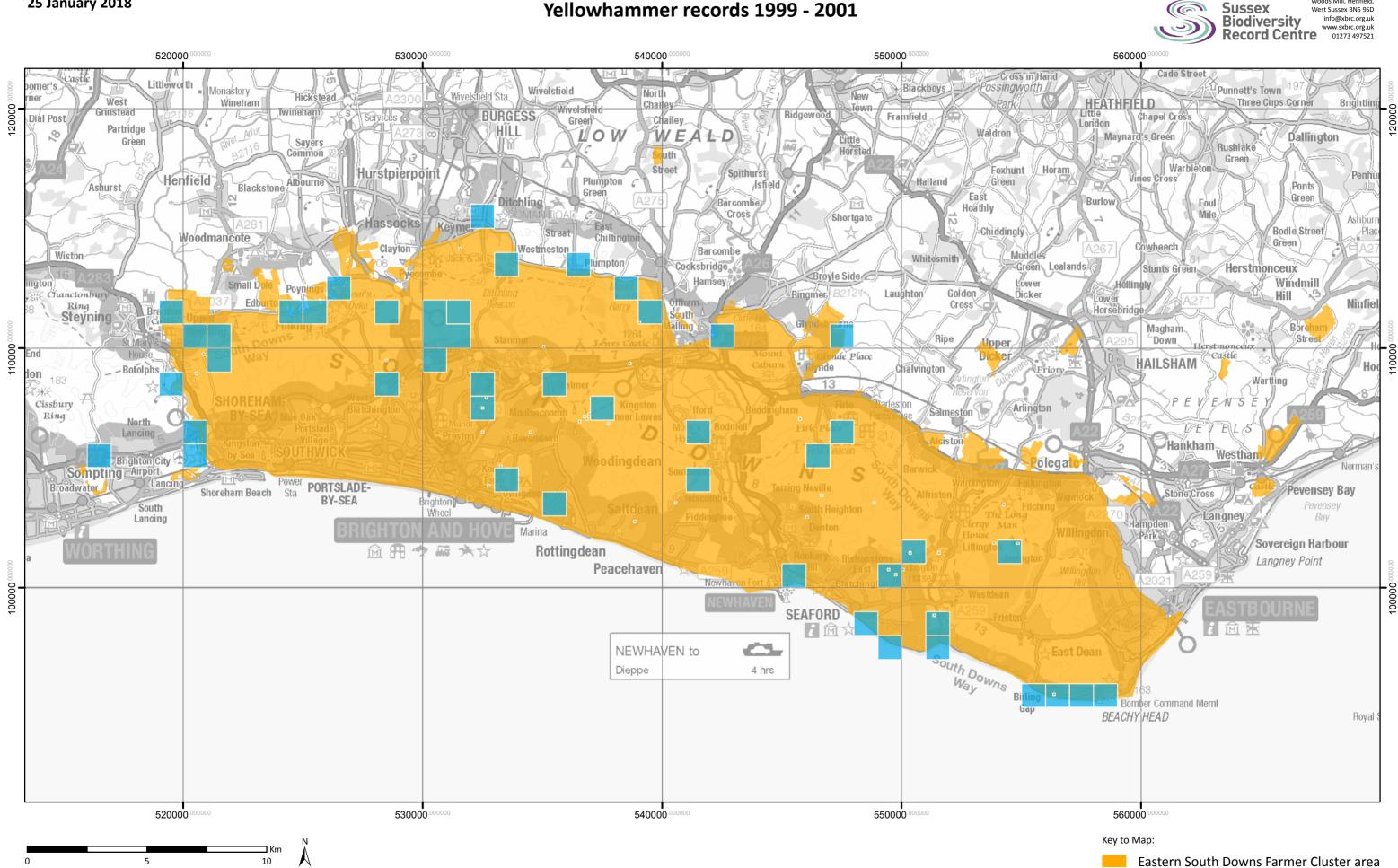
10

# Eastern South Downs Farmer Cluster area Species Record

Woods Mill, Henfield,

West Sussex BN5 9SD

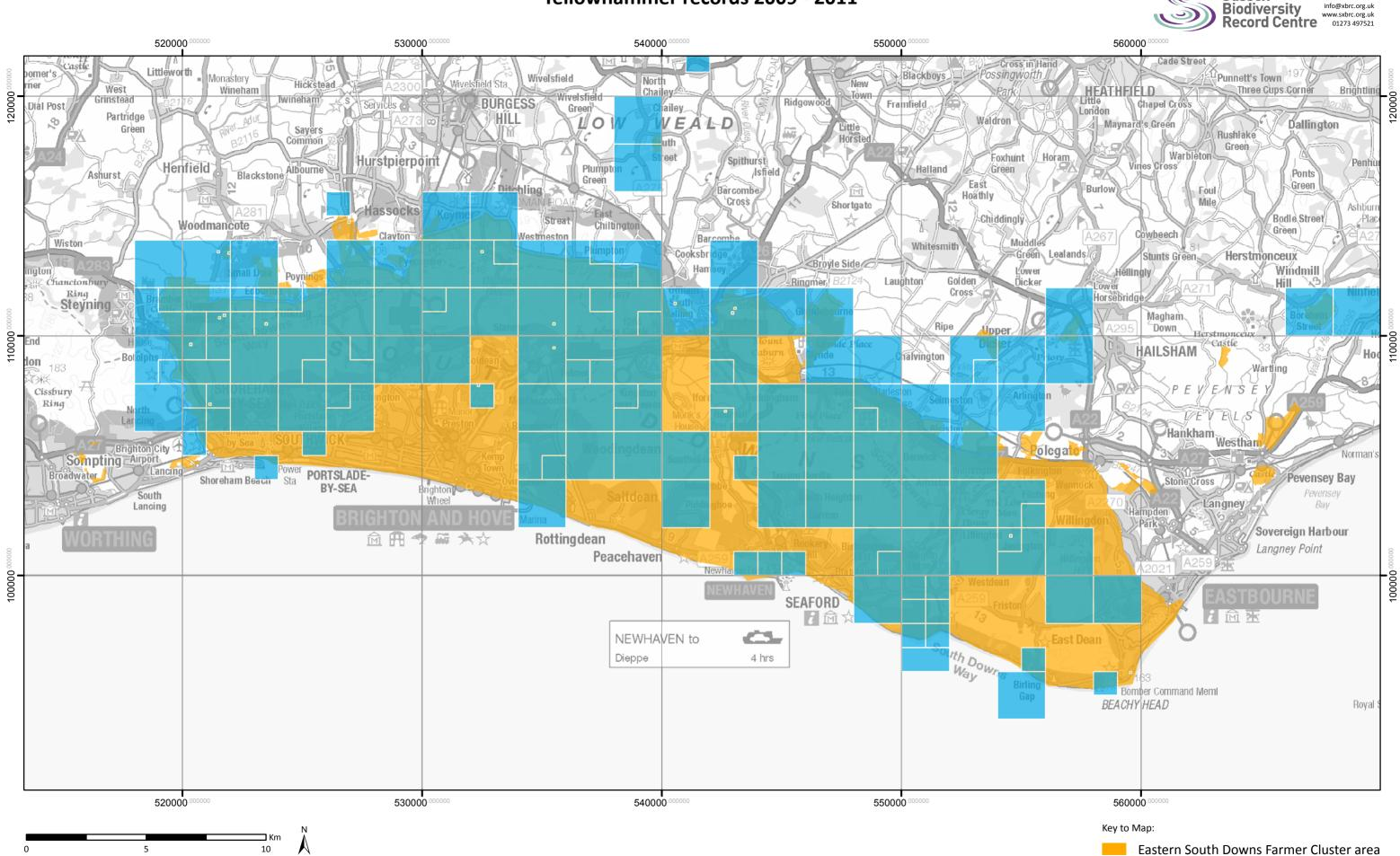
### Yellowhammer records 1999 - 2001



This map contains Ordnance Survey Open Data © Crown copyright and database rights 2018 Ordnance Species Record

Species data is provided to SxBRC by a range of individual recorders, recording groups, private, public and charitable sector organisations. Data remains the property of the

### Yellowhammer records 2009 - 2011



Species data is provided to SxBRC by a range of individual recorders, recording groups, private, public and charitable sector organisations. Data remains the property of the

Species Record

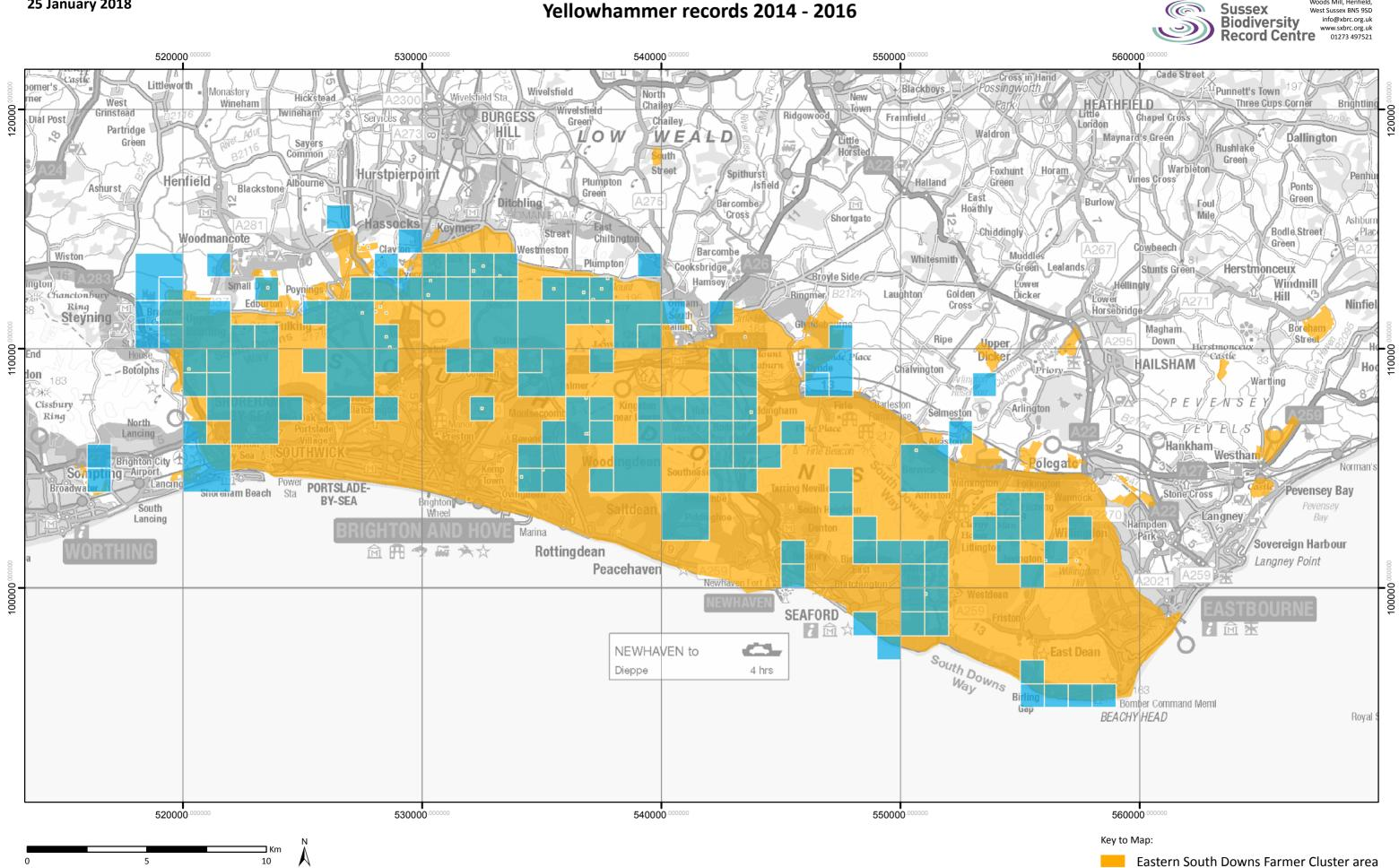
Woods Mill, Henfield,

West Sussex BN5 9SD

 $(\bigcirc$ 

Sussex

### Yellowhammer records 2014 - 2016



This map contains Ordnance Survey Open Data © Crown copyright and database rights 2018 Ordnance Species Record

Species data is provided to SxBRC by a range of individual recorders, recording groups, private, public and charitable sector organisations. Data remains the property of the